



TABLE OF CONTENTS

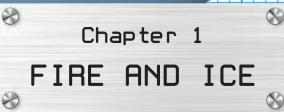


Chapter 1 Fire and Ice	
Chapter 2 Drones in Action10	
Chapter 3 Working for Us14	
Chapter 4 Saving Animals	
Chapter 5 Search and Rescue	
Chapter 6 Delivery Drones	
Chapter 7 Fighting Fires35	
Chapter 8 Chasing Storms	
Chapter 9 Diving into the Ocean	
Chapter 10 What's Next?	
Glossary50	









It is dark out.

But you can see a red glow.

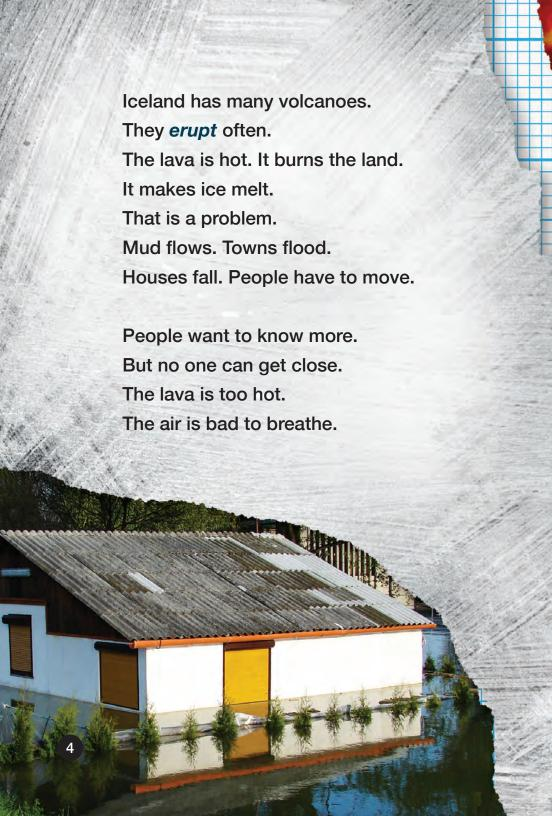
Boom!

Fire shoots up. Sparks fly.

Hot lava flows down a sheet of ice.

It is a volcano.

It is erupting in Iceland.









Eric Cheng flew to Iceland in 2014.

He had an idea.

People could not get close to the volcano. But he had something that could.

Cheng drove near the volcano.

Then he hiked in closer.

He wore a gas mask.

The air was bad.

It was full of hot dust.

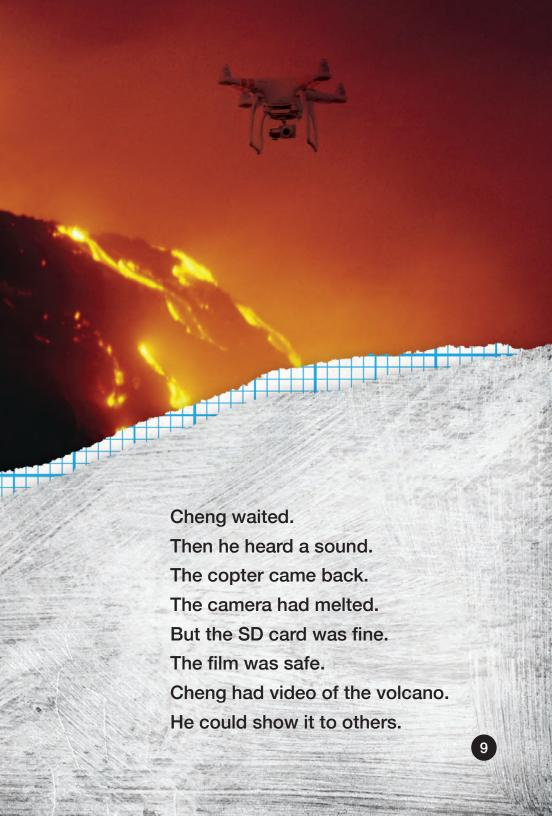
He sent up a small *helicopter*.

It had a camera on it.

DRONE DATA

Eric Cheng travels the world. He uses his flying camera to film nature, animals, and sporting events.

The copter flew to the volcano.
It got close. It filmed the lava.
Cheng tracked it on his phone.
But then something went wrong.
He could not see the copter.



DRONES

What if you could see from the sky
What is a UAV?

What if someone was watching you?

How do drones know where to go?

How would you use a UAV?

SADDLEBACK EDUCATIONAL PUBLISHING www.sdlback.com

red rhino

